Arizona, Linen Radio Cards

Post Card Collection

Section 2—G to Indians-Apache

By Al Ring

LINEN ERA (1930-1945 (1960?)

New American printing processes allowed printing on postcards with a high rag content. This was a marked improvement over the "White Border" postcard. The rag content also gave these postcards a textured "feel". They were also cheaper to produce and allowed the use of bright dyes for image coloring. They proved to be extremely popular with roadside establishments seeking cheap advertising. Linen postcards document every step along the way of the building of America's highway infra-structure. Most notable among the early linen publishers was the firm of Curt Teich. The majority of linen postcard production ended around 1939 with the advent of the color "chrome" postcard. However, a few linen firms (mainly southern) published until well into the late 50s. Real photo publishers of black & white images continued to have success. Faster reproducing equipment and lowering costs led to an explosion of real photo mass produced postcards. Once again a war interfered with the postcard industry (WWII). During the war, shortages and a need for military personnel forced many postcard companies to reprint older views WHEN printing material was available.

Photos at 43%.

Arizona, Linen Index

Section 1: A to Z

Agua Caliente

Ajo Animals Apache Trail Arizona Ash Fork Benson

Bisbee Canyon De Chelly Canyon Diablo Canyon Lake Casa Grande Chandler

Chiricahua/Wonderland Of Rocks

Claypool
Colossal Cave
Comedy
Coolidge/Dam
Cottonwood
Datelan
Douglas
Ehrenberg
Elgin

Flowers/Fruit/Cactus/Desert/Sunset/Trees

Gila Bend
Glendale
Globe/Miami
Goldroad
Grand Canyon
Holbrook

Fish Creek

Flagstaff

Hoover Dam/Boulder Dam

Indians

Indians Apache Indians Hopi Indians Navajo

Jerome Kingman Lake Mead Lee's Ferry Litchfield Littlefield

Marble Canyon/Navajo Bridge

Mesa

Meteor Creator

Montezuma's/Castle/Well

Monument valley Mt. Lemmon

Needles

Old Tucson

Painted Desert

Petrified Forest

Phoenix

Picacho Peak

Prescott

Roosevelt/Dam/Lake

Route 66 Sabino Canyon

Safford Salt River San Francisco San Xavier Scottsdale

Sedona/Oak Creek Canyon

Seligman Show Low Springerville Sunset Crater Superior

Superstition/Snow Bowl

Tempe
Texas Canyon
Tombstone
Tonto/Cliff
Trains
Tucson
Tumacacori
Tuzigoot

University Of Arizona

Wickenburg
Wilhoit
Williams
Window Rock
Winslow
Wupatki
Yarnell
Yuma

Gila Bend

Glendale

Globe/Miami







15,592F Hopp's Western Lodge-Gila Ben

D-2777 Gila Auto Court Gila Bens, Ariz.

D-3329 Stout's Hotel Café And Lobby





5486 Kiser Motor Court

K2389 Kiser Motor Court








El Ray Hotel Court Globe, Arizona

G-1 Broad Street At Court House, Globe


G-10 South Broad Street, Dominion Hotel

Globe/Miami

Goldroad




G-11 View Of Globe, Arizona Seen From



G-4 View Of International Smelter And




G-45 Queen Creek Gorge, Globe-Miami



G-5 The Mitten Above Devil's Canyon, G



G-7 Queen Creek Bridge, On U. S. Highw G-8 Castle Dome Mine Seen From U. S.





Sea Breeze Motel, On U. S. Highway 60



1994 Goldroad, Arizona

Grand Canyon



100M 8-48 The Grand Canyon Kdachrom



1015 Aspen Trees, North Rim of Grand C




1079N Union Pacific Lodge, North Rim,



118 Air View Of Grand Canyon, Arizona



150M 1-51 The Grand Canyon Color Foto



150M 6-50 TWA The Grand Canyon Col



22 Grand Canyon National Park Looking



24 Grand Canyon National park Grand Ca




26 Grand Canyon National Park



29 Grand Canyon National Park

1676



29479N John Burroughs Called The Gra




2A-H211 The North Rim



2A-H213 The Kaibab National Forest



2A-H227 Point Imperial



3 Grand Canyon (North Rim)



32 Grand canyon National Park



32572 In The Gorges Of This Canyon Ch




326 Grand Canyon National Park 9-2118



326 Grand Canyon National, Park, Arizo



330 Grand Canyon Of The Colorado Rive



34 Grand Canyon National Park View Fr




35 Grand Canyon National Park 1682



36 Grand Canyon National Park 1683



36 In The Borges Of This Canyon Chisel



38 Grand Canyon National Park, 1685



3A-H30 The Grand Canyon Of The Color




4 Grand Canyon (South Rim)



4817 Bright Angel Point, North Rim, Gra



4A-H309 Point Sublime




4A-H311 Deer In Kaibab National Forest



530 Indian Watch Tower, Desert View



5A-H353 Cape Royal




6B-H1109 North Rim, Grand Canyon N



6B-H1189 Grand Canyon National Park



7A-H1111 The North Rim Of The Grand




81 Grand Canyon Of Arizona In The Ole



8A-H1523 On Hermit Trail, Grand Canyo



8A436 Bright Angel Lodge And Cabins



8A-H846 Grand Canyon Lodge, North Ri



8A-H847 Dining Room, Grand Canyon




8A-H850 View Of Grand Canyon From T



8A-H854 Point Imperial




8A-H856 De Luke Cottages In The Aspe



8B-H100 Yaki Point




8B-H101 Bright Angel Trail Switchbacks




8B-H103 Hopi Watch Tower, Grand Ca



8B-104 Greetings From Grand Canyon




8B-H229 Grand Canyon National Park



8B-H84 Duck On The Rock, Grand Cany



8B-H85 Bright Angel Trail, Grand Canyo



8B-H86 Tonto Plateau, Grand Canyon




8B-H87 Granite Gorge, Grand Canyon



8B-H88 Pima Point, Grand Canyon, Ariz




8B-H89 Zoroaster Temple, Grand Canyo




8B-H91 North From Verkamp's Grand



8B-H92 Indian Gardens, Grand Canyon



8B-H93 Phantom Ranch, Grand Canyon



8B-H94 Hopi Point, Grand Canyon




8B-H95 Bright Angel Creek




8B-H96 Kaibab Suspension Bridge, Gran



8B-H97 The Lookout, Grand Canyon



8B-H98 Yavapai Point, Grand Canyon




8B-H99 Kaibab Trail, Grand Canyon



9A-H521 Desert View, Grand Canyon




950 Grand Canyon




Afterglow From Hopi Point



Air View Of Grand Canyon



C 503 Grand Canyon, Arizona



Desert View



El Tovar Hotel On The Rim



Foot Of Kaibab Trail And Bridge Across



G.11 Grand Canyon From El Tovar Hotel




G. C. 1 Greetings From Grand Canyon



G. C. 13 Air View Of Grand Canyon, Ariz G. C. 14 Grand Canyon National 6B-H35





G. C. 17 Leap For Life, Grand Canyon




G. C. 5 Deer And Fawn Grand Canyon



G. C. 8 El Tovar Hotel On The Rim



G. C. 11 The Grand Canyon Of Arizona



G.C. View From El Tovar Hotel, Grand



G.C.14 Grand Canyon National Park, Ari




G.C.15 Painting In Indian Watchtower



G.C.16 Indian Watchtower, Desert View



G.C.3 Grand Canyon In The Winter



G.C.-6 Foot Of Kaibab Trail And Bridge



G.C.-7 The Zoroaster And Colorado Rive




G.C.9 Grand Canyon From Moran Point




G-12 Grand Canyon In Winter 1A223



G-12 Grand Canyon In Winter 9-2098



G-2 Grand Canyon From The Air



GC-10 Looking North From The Watch



GC-18 Navajo And Hopi Indians On The



GC-2 Grand Canyon From The Air



GC-4 The Battleship From El Tovar




Grand (1) Canyon From Moran Point




Grand (2) Canyon In Winter



Grand (3) Canyon From The Air



Grand (4) Canyon




Grand Canyon SET National H-1504




Grand Canyon SET National H-1514



Grand Canyon SET National H-2912



Grand Canyon SET National H-3956




Grand Canyon SET National H-3986



Grand Canyon SET National H-3988



Grand Canyon SET National H-3991




Grand Canyon SET National H-3993



Grand Canyon SET National H-3994



Grand Canyon SET National H-3995



H-1504 The Granite Gorge From Bright A



H-1507 One Of The Sheer Walls On Her



G-1510 Hotel El Tovar, Grand Canyon



H-1513 The Colorado River At Foot Of



H-1514 Sunset From Mohave Point, Gra



H-1516 Northwest From Pima Point, Gr



H-1523 The Grand Canyon, Arizona



H-1540 The Lookout Studio, Grand Cany



H-1544 General View From Mohave Poi



H-1914 The Hopi House, Grand Canyon



H-1915 Hotel El Tovar, Grand Canyon




H-2101 The Battleship, Grand Canyon



H-2280 The Canyon From Grand View,



H-2909 From Grand View Point, Grand




H-2911 Early Morning View Over The



H-2912 Ribbon Falls, Grand Canyon Na



H-3105 Sunset In The Granite Gorge, Gr



H-3125 Moran Point, Grand Canyon Nat



H-3145 A Party On Bright Angel Trail




H-3146 The High Wall At Grand View



H-3147 Along The River At Grand View,



H-3628 Kickapoo, A Veteran Of The Trai



H-3956 Kibab Suspension Bridge Over



H-3959 On Kaibab Trail Grand Canyon



H-3962 Near Grand View, Grand Canyon



H-3963 Phantom Ranch, "In The Land Of H-3986 Native Deer Near El Tovar Hotel





H-3988 Trail Party Below Yaki Point



H-2909 From Grand View Point, Grand




H-3990 From Near El Tovar, Grand Cany



H-3991 Northeast From Near El Tovar



H-3992 Sheer Wall On Desert View Road



H-3993 Glimpse Of Bright Angel Trail



H-3994 View From Near Powell Memori



H-3995 Clouds And Shadows, Grand Can




H-3996 Near Mohave Point, Grand Cany



H-4192 A View From Yavapai Footpath



H-4194 North From Near Hopi Point



H-4195 Northwest From Powell Memoria




H-4196 Looking North From Near Yaki



H-4197 Looking Across From El Tovar Ho H-4201 El Tovar On The Rim, Grand Can






H-4202 A Storm In The Canyon, From P



H-4203 West From Point, Grand Canyo



H-4204 The Colorado River From Moha




H-4205 North From Pima Point, Grand C



H-4206 Hermit's Rest, Grand Canyon Na



H-4207 The Fireplace At Hermit's Rest,



H-4208 The Outlook From Hermit's Rest,




H-4209 Yavapai Observation Station




H-4210 Road Through Kaibab National




H-4311 Kaibab Trail From Yaki Point,



H-4212 Looking Toward Vishnu Temple



H-4213 Grand View Point, Grand Canyo




H-4214 The Indian Ruins At Moran Poin



H-4215 Wayside Museum Of Archaeology H-4216 Near Lipan Point, Grand Canyon





H-4219 The Watchtower At 7A-H652



H-4219 The Watchtower AT SA49



H-4220 The Kiva, Desert View, Grand



H-4222 Looking North From The Watcht




H-4223 Snake Altar In The Watchtower



H-4224 Hopi Painting In The Watchtower




H-4242 "Afternoon", View From The Wa



H-4242 "Afternoon", View From The W



H-4243 Looking North From The Watcht




H-4452 The Watchtower At Desert View,



H-4453 Sunset From Hopi Point, Grand C



H-4454 On Kaibab Trail, Grand Canyon



H-4456 Bright Angel Lodge And Cabins



H-4459 A Corner In The Lounge, Bright A H-4463 Maricopa Point, Grand Canyon





H-4470 Bright Angel Lodge On The Can



H-4471 Entrance To Bright Angel Lodge



H-4472 The Lobby, Bright Angel Lodge,



H-4473 Coffee Shop, Bright Angel Lodge



H-4477 Dining Room, El Tovar Hotel, Gr H-4491 Native Deer On Steps Of Bright





H-4563 Main Lodge Of The Auto Cabin



Hopi House




Indian Watch Tower, Desert View



K 110 Grand Canyon, North Rim




Looking North From Watch Tower, Deser



North From Verkamp's Grand Canyon



Northwest From Grandeur Point



Painting In Indian Watchtower, Desert Vie Panorama From Grand View Point



Al Ring - Arizona Postcards-Linen: Grand Canyon



The Battleship



The Lookout, Grand Canyon, Arizona



Two Canyon Sentinels



View From Hopi Point



The Grand Canyon Of Arizona



The Towering Cliffs Above Hermit Camp



View From Bright Angel Point, North Ri



View From Point Sublime, North Rim




The Kiva Of The Indian Watchtower, De




The Zoroaster And Colorado River




View From El Tovar Hotel





D-2291 Scenes Along The Grand Canyon

D-4349 Grand Canyon National Park



D-5711 Grand Canyon National Park Arizona



D-4784 Grand Canyon National Park And Other Arizona Scenes


Holbrook



G-13 Greetings From Holbrook, Ariz.



H-1 Greetings From Holbrook, Ariz.



14 Boulder Dam, Intake Towers And Ari




1B-H2428 Hoover (Boulder) Dam And A




1B-H2429 Lake Mead Flowing Over Spil




1B-H2430 Arizona Spillway And Highwa



1B-H2432 Boulder Dam Crest And Switc



1B-H2433 Transcontinental Highway Ac




1B-H2434 Hoover (Boulder) Dam And B



1B-H408 Hoover (Boulder) Dam Power




20 Upstream Face Of Boulder Dam, Lake M



21 Boulder Dam From Elk's Point



25366N Generators, Nevada Side of Boul




25367N Downstream Face, Boulder Dam



25633N Visitor's Corridor Inside Boulder




28107N Arizona Spillway And Highway



29067N Arizona Spillways And Lake, Bo



4 1651 Arizona Spillway And Highway




44 Lake Meade And Hoover (Boulder) D



45 Power House Of The Great Hoover (B



48 Hoover (Boulder) Dam Showing Fortif



51 Sunset On Lake Meade Near Hoover



52 Speed Boating On Lake Meade At Ho



54 Distant Air View Showing Colorado





56 Arizona Spillway Of Hoover (Boulder 5A-H1044 Boulder Dam, Colorado River P



5A-H1425 Colorado River, Looking Dow




6A-H1181 Lowering Loaded Box Car, B




6A-H1182 Downstream Face, Hoover (B



6A-H2036 Boulder Dam-Intake Towers A



6B-H124 Boulder Dam, Nevada-Arizona




74662 Boulder Dam-Upstream Face And




7A-H1926 Boulder Dam-Downstream Fa



7A-H1927 Highway Across Boulder Dam




7A-H1928 Boulder Dam-Upstream Face




7A-H2445 Transcontinental Highway Bet




7A-H2448 Boulder Dam At Night



8 1655 Boulder Dam And Lake



82402 Hoover Dam, Nevada-Arizona



9A-H1466 Sunset At Hoover (Boulder)



9A-H1503 Transcontinental Highway Near




9A-H1504 Illuminated Roadway And Int



9A-H962 Bronze Figures At base Of Flag



OB-H1464 Boulder Dam And Arizona W






Sparser View of Quora Wolder Ster, planting Factor Chance Chance for Factor


OB-H1465 Arizona Spillway, Boulder Da

OB-H800 Hoover (Boulder) Dam And P

OC-H1600 Upstream View Of Hoover (B




D-6763 Boulder Dam



Hoover (Boulder) Dam



120 Indian Pottery Vendors, New Mexico



122 Pueblo Indian Woman Baking Bread




180 The Buffalo Dance Of The Pueblo



23 Indian Pueblo In Ole Southwest




324 Indian Women Weaving A Sash



32646N Santiago Naranjo Of Santa Clara



344 "Out In The Great Open Spaces"



40 An Arizona Indian



43081 Chili (Red Peppers) Drying In Fro




47 Pueblo Indian Women Making Pottery



556 A Typical Indian Pueblo



5700 A Pueblo Indian Child



A-14 Indian Buildings And Alvarado Hot





C-20 Last Of U.S. Army's Indian Scouts, D-21 Chili (Red Pepper) Drying In Front

Al Ring - Arizona Postcards-Linen: Indians



D-46 A Typical Indian Home In The Sou



G-35 Pueblo Indians Making Hollow Log



G43 Indian Silversmiths Making Jewelry



GC-18 Navajo And Hopi Indians On The



H-13089 Pueblo Indian Drilling Turquois



H-2075 The First Riding Lesson, Arizona



H-3140 Pueblo Pottery Vendors, Albuque



I-23 Papago Women Playing Taka At Ro




I-24 Papago Olla Race, Part Of Indian Da




I-25 Little Papago Girl Carrying Water



I-26 Papago Boy Stringing Chili Peppers



I-28 Papago Squaw Weaving A Grain-S



I-29 Papago Indian Making Pottery



I-30 Papago Basket Maker



I-35 Pima Indians At Home, Arizona

Al Ring - Arizona Postcards-Linen: Indians



I-49 Indian Drilling Turquoise



I-73 Chemehuevi Basket Maker, Making



I-76 Yuma Indian Squaw




N-15 1B-H477 Indian Symbols




N-18 8A-H1717 Greeting From The Indi



N-8 Indian Lament



D-5018 Indian Life In The Southwest



D-5070 Indians Of The Southwest